

Basins, Catchments and Receiving Waters of the Black Ross Water Quality Improvement Plan Area

Appendix A

TCC USQMP Atlas site descriptions

TCC USQMP Atlas site descriptions (Atlas/alphabetical order)

Index of sites:

Alligator Creek - above Bruce Highway [37] Alligator Creek - below Bruce Highway [38] Anderson Park Lakes – Mundingburra [1] Antill Plains Creek - Lower Catchment [54] Antill Plains Creek - Upper Catchment [55]

Arcadia [36]

Belgian Gardens Drainage [2]

Blakey's Crossing [3]

Bohle River to Cape Pallarenda Foreshore [40]
Bohle River – north of Bruce Highway [4]
Bohle River – south of Bruce Highway [5]
Campus Creek – James Cook University [41]
Cape Pallarenda to Kissing Point Foreshore [42]

Duck Creek – Magnetic Island [51]

Endeavour Creek and Gorge Creek – Horseshoe Bay [31]

Freshwater Swamps – Cape Cleveland [9]
Goondi Creek – South Townsville [10]
Gordon Creek – Idalia/South Townsville [11]

Gustav Creek – Nelly Bay [32] Horseshoe Bay Foreshore [33] Horseshoe Bay Swamp [34] Idalia Lagoons [12] Inlet Drains to Lakes [23]

Kissing Point to Ross River – The Strand [19]

Lakes Development Stage I [21] Lakes Development Stage II [22] Lavarack Creek - Annandale [43] Louisa Creek - Bohle [14]

Magnetic Island – Beaches and Rocky Foreshores [52]

Mindham Creek Drain – Mindham Park [41]

Mt St John Area – Bohle River [15]

Nelly Bay Foreshore [35] One Mile Creek [6] Pee Wee Creek [16] Picnic Bay Foreshore [36] Rocky Springs [45] Ross Creek [17]

Ross River – Aplin's Weir to Rooney's Bridge [28] Ross River – Black's Weir to Gleeson's Weir [26] Ross River – Gleeson's Weir to Aplin's Weir [27] Ross River – Reservoir to Black's Weir [25] Ross River – Rooney's Bridge to Mouth [29] Ross River - catchment above Dam [56]

Ross River Reservoir [57] Sach's Creek – Oak Valley [58]

Sandfly Creek [61]

Slippery Rocks Creek – Rocky Springs [47]

(Alligator Creek Sub Basin)
(Alligator Creek Sub Basin)
(Lower Ross River Sub Basin)
(Upper Ross River Sub Basin)
(Upper Ross River Sub Basin)
(Magnetic Island Sub Basin)
(Lower Ross River Sub Basin)
(Bohle River Sub Basin)
(Bohle River Sub Basin)
(Bohle River Sub Basin)
(Bohle River Sub Basin)
(Lower Ross River Sub Basin)
(Lower Ross River Sub Basin)
(Lower Ross River Sub Basin)
(Magnetic Island Sub Basin)

(Magnetic Island Sub Basin)

(Alligator Creek Sub Basin and Haughton)

(Lower Ross River Sub Basin) (Lower Ross River Sub Basin) (Magnetic Island Sub Basin) (Magnetic Island Sub Basin) (Magnetic Island Sub Basin) (Stuart Creek Sub Basin) (Lower Ross River Sub Basin) (Bohle River Sub Basin) (Magnetic Island Sub Basin) (Lower Ross River Sub Basin) (Bohle River Sub Basin) (Magnetic Island Sub Basin)

(Magnetic Island Sub Basin)
(Stuart Creek Sub Basin)
(Lower Ross River Sub Basin)
(Upper Ross River Sub Basin)
(Upper Ross River Sub Basin)
(Upper Ross River Sub Basin)
(Stuart Creek Sub Basin)

(Stuart Creek Sub Basin)

(Lower Ross River Sub Basin)

(Bohle River Sub Basin)

Stoney Creek – Roseneath [48]
Stuart Creek - Stuart [18]
Three Mile Creek - Pallarenda [49]
Townsville Town Common
Vantassel Creek - Pallarenda [20]
West Point to Cockle Bay Foreshore [53]
Whites Creek Catchment - Nome [50]
Woolcock Street Channel [24]

(Stuart Creek Sub Basin)
(Stuart Creek Sub Basin)
(Lower Ross River Sub Basin)
(Bohle River Sub Basin)
(Stuart Creek Sub Basin)
(Magnetic Island Sub Basin)
(Alligator Creek Sub Basin)
(Lower Ross River Sub Basin)

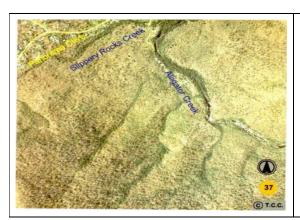
Previously available at http://www.soe-townsville.org/external_inlandwaters/usqmp.html

Alligator Creek - above Bruce Highway [37] (Alligator Creek Sub Basin)

Site Description

- Wildlife habitat corridor: Riparian Corridor major drainage line
- Heritage Listing and Zoning: Currently unassigned
- Natural Habitat Quality: Disturbed Habitat, Transformed and/or Degraded Habitat
- Conservation value: High
- Important wildlife habitat
- Perennial freshwater habitats
- Closest flowing freshwater creek to Townsville
- Best example of rainforest element riparian vegetation and flood plain paperbark

- Freshwater fishery
- A catchment care group is currently being formed in Alligator Creek
- National Park camping grounds
- High-level of use for nature-based recreation (upper catchment)
- Floating aquatic weeds (including Pistia, Salvinia & Hyacinth) require a catchment based integrated management approach
- Exotic grass and fire regime management is required for riparian areas, which are currently disturbed in much of the lowland areas
- Altered hydrology from levees, roads etc





1. RIKES (1990) p35,36. 2. Wetlands of Townsville (1996) Report 96/28 p9-10, 39. 3. Townsville - Thuringowa Strategy Plan (1996) - NCDP p14 Appendix 2

Alligator Creek - below Bruce Highway [38] (Alligator Creek Sub Basin)

Site Description

- Wildlife habitat corridor: Riparian Corridor Major drainage line
- Heritage Listing and Zoning: Currently unassigned
- Natural Habitat Quality: Disturbed Habitat, Transformed and/or Degraded Habitat
- Important Wildlife habitat
- Perennial freshwater habitats Closest flowing freshwater creek to Townsville
- Best example of rainforest element riparian vegetation and flood plain paperbark forest on Townsville area lowland
- Conservation value: High

- Floating aquatic weeds (including Pistia, Salvinia & Hyacinth) require a catchment based integrated management approach
- Exotic grass and fire regime management is required for riparian areas which are currently disturbed in much of the lowland areas
- Sewage disposal





1. RIKES (1990) p35,36. 2. Wetlands of Townsville (1996) Report 96/28 p9-10, 39. 3. Townsville - Thuringowa Strategy Plan (1996) - NCDP p14 Appendix 2

Anderson Park Lakes – Mundingburra [1] (Lower Ross River Sub Basin)

Site Description

- Wildlife habitat corridor: Riparian Corridor major drainage line
- Heritage Listing and Zoning: Currently unassigned
- Natural Habitat Quality: Transformed and/or Degraded Habitat
- Conservation value: Currently undefined
- Fish habitat
- Waterbird habitat

- Recreational use in urban area aesthetic value
- Stormwater contamination
- Stormwater drainage and retention area





1. RIKES (1990) p35,36. 2. Wetlands of Townsville (1996) Report 96/28 p9-10, 39. 3. Townsville - Thuringowa Strategy Plan (1996) - NCDP p14 Appendix 2.

Antill Plains Creek - Lower Catchment [54] (Upper Ross River Sub Basin)

Site Description

- Wildlife habitat corridor: Riparian Corridor
- Heritage Listing and Zoning: Currently unassigned
- Natural Habitat Quality: Disturbed Habitat, Transformed and/or Degraded Habitat
- Conservation value: Very High
- Semi-perennial inland freshwater lagoons within creek channel
- Habitat connectivity linking Anthill Plains with Mt Elliott National Park

- Maintenance of high water quality to supply Ross Reservoir
- Nature based recreation
- Grazing and exotic vegetation impacts especially on riparian zone





1. RIKES (1990) p35,36. 2. Wetlands of Townsville (1996) Report 96/28 p9-10, 39. 3. Townsville - Thuringowa Strategy Plan (1996) - NCDP p14 Appendix 2

Antill Plains Creek - Upper Catchment [55] (Upper Ross River Sub Basin)

Site Description

- Wildlife habitat corridor: Riparian Corridor major drainage line
- Heritage Listing and Zoning: Currently unassigned
- Natural Habitat Quality: Disturbed Habitat, Transformed and/or Degraded Habitat
- Conservation value: Medium High
- Habitat connectivity linking Anthill Plains to Mt Elliott National Park

- Catchment and Creek are one of the major sources of potable water to the Ross River Reservoir
- Wilderness Recreation
- Grazing and exotic vegetation impacts on riparian zone
- Fire Management





1. RIKES (1990) p35,36. 2. Wetlands of Townsville (1996) Report 96/28 p9-10, 39. 3. Townsville - Thuringowa Strategy Plan (1996) - NCDP p14 Appendix 2

Arcadia [36] (Magnetic Island Sub Basin)

Site Description

- Wildlife habitat corridor: Riparian Corridors major drainage line
- Heritage Listing and Zoning: Some GBRMP Marine National Park 'B' Natural
- Habitat Quality: Transformed and/or degraded habitat
- Conservation value: Currently unassigned but High in some areas
- Offshore seagrasses and coastal mudflats
- Fringing reefs

- Tourism Outdoor recreation
- Popular area for reef walking and snorkelling in Geoffrey Bay
- Impacts on reefs by anchor damage and trampling
- Potential for heavy metal and/or oil spill pollution from vessel operations
- Urbanisation





1. RIKES (1990) p35,36. 2. Wetlands of Townsville (1996) Report 96/28 p9-10, 39. 3. Townsville - Thuringowa Strategy Plan (1996) - NCDP p14 Appendix 2.

Belgian Gardens Drainage [2] (Lower Ross River Sub Basin)

Site Description

- Wildlife habitat corridor: Currently undefined
- Heritage Listing and Zoning: Currently unassigned
- Natural Habitat Quality: Transformed and/or Degraded Habitat
- Conservation value: Currently undefined

- Urban stormwater drainage
- Litter
- Flood mitigation purposes





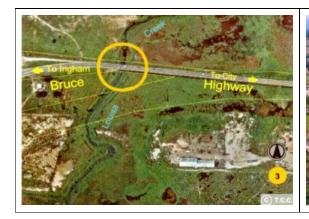
1. RIKES (1990) p35,36. 2. Wetlands of Townsville (1996) Report 96/28 p9-10, 39. 3. Townsville - Thuringowa Strategy Plan (1996) - NCDP p14 Appendix 2.

Blakey's Crossing [3] (Bohle River Sub Basin)

Site Description

- Wildlife habitat corridor: Riparian Corridor major drainage line
- Heritage Listing and Zoning: Part of National Estate registered as Townsville Town Common and Environs by AHC
- Natural Habitat Quality: Transformed and/or Degraded Habitat
- Conservation value: Medium
- Contiguous habitat corridor with Town Common
- Scenic amenity
- Waterfowl habitat and associated flora and fauna
- Fish habitat including juvenile barramundi
- Once a rich wetland site, but now degraded in places

- Retention Basin
- Exotic vegetation
- Litter and pollution
- Fire Management
- May require upstream retention basins to improve water quality
- Appropriate control of weeds required
- Potential for grazing






1. RIKES (1990) p35,36. 2. Wetlands of Townsville (1996) Report 96/28 p9-10, 39. 3. Townsville - Thuringowa Strategy Plan (1996) - NCDP p14 Appendix 2.

Bohle River to Cape Pallarenda Foreshore [40] (Bohle River Sub Basin)

Site Description

- Wildlife habitat corridor: Riparian Corridor major drainage line
- Contiguous Habitat Corridor
- Heritage Listing and Zoning: GBRMP National Park "A" area near Pallarenda
- Natural Habitat Quality: Natural Habitat and some Disturbed Habitat
- Conservation value: Currently undefined
- Natural Habitat buffer adjoining high value fishery wetlands area
- Contains endangered and vulnerable regional ecosystems
- Last remaining example of Mt Low beach vine thicket
- Connectivity between habitat types including regional connectivity and proximity to Bohle Plains leasehold areas to the south
- Fish, waterbird and estuarine crocodile habitat

- Supports commercial and recreational fisheries
- Freehold tenure of beach vine thicket remnant requires agency extension and conservation agreement to ensure retention of representative habitat area
- Fishing pressure





1. RIKES (1990) p10, 35-36. 2. Wetlands of Townsville (1996) Report 96/28 p6-7. 3. Townsville - Thuringowa Strategy Plan (1996) - NCDP p62 Appendix 2, Figure 1,2 & 5, p11 Section 2. 4. GBRMPA Zoning Information

Bohle River – north of Bruce Highway [4] (Bohle River Sub Basin)

Site Description

- Wildlife habitat corridor: Riparian Corridor minor drainage line
- Contiguous Habitat Corridor
- Heritage Listing and Zoning: part of National Estate registered as Townsville Common and Environs by AHC
- Declared Fish Habitat Area Management 'B' under Queensland Fisheries Act
- Natural Habitat Quality: Disturbed Habitat
- Conservation value: Currently undefined
- Wetland complex composed of mangrove estuaries, saltpans, brackish sedgelands and freshwater swamps
- Fish habitat & waterbird habitat
- Estuarine crocodile habitat
- Representation of old plains land system Habitat connectivity south to Hervey's Range

- Drainage development and land reclamation
- Loam extraction from riparian zone
- Previous sand extraction
- Commercial and recreational fishing
- Stream bank erosion
- Exotic vegetation





1. RIKES (1990) p35,36. 2. Wetlands of Townsville (1996) Report 96/28 p9-10, 39. 3. Townsville - Thuringowa Strategy Plan (1996) - NCDP p14 Appendix 2

Bohle River – south of Bruce Highway [5] (Bohle River Sub Basin)

Site Description

- Wildlife habitat corridor: Riparian Corridor minor drainage line
- Contiguous Habitat Corridors
- Heritage Listing and Zoning: Currently unassigned
- Natural Habitat Quality: Disturbed Habitat
- Conservation value: Low, some areas High
- Public open space and nature based recreation
- Upper catchment has high value wetland or riparian zone

- Licensed discharge of sewage effluent
- Urban stormwater drains lack retention basins
- Erosion from catchment activities
- Sand extraction from riparian zone
- Floating aquatic weeds
- Fire Management
- Littering
- Riparian vegetation removal
- Urban and industrial development in catchment





Campus Creek – James Cook University [41] (Lower Ross River Sub Basin)

Site Description

- Wildlife habitat corridor: Riparian Corridor minor drainage line
- Heritage Listing and Zoning: Currently unassigned
- Natural Habitat Quality: Transformed and/or Degraded Habitat
- Conservation value: Low Medium

- Urban open space
- Nature based recreation
- Site of Townsville City Council habitat rehabilitation by the community





1. RIKES (1990) p35,36. 2. Wetlands of Townsville (1996) Report 96/28 p9-10, 39. 3. Townsville - Thuringowa Strategy Plan (1996) - NCDP p14 Appendix 2

Cape Pallarenda to Kissing Point Foreshore [42] (Lower Ross River Sub Basin)

Site Description

- Heritage Listing and Zoning: Contains GBRMP National Park 'A' area
- Natural Habitat Quality: Currently undefined
- Conservation value: Currently undefined
- Remarkable diversity of marine and terrestrial habitats
- Significant archaeological record
- Extensive intertidal area for wading birds
- Seagrass beds (dugong, fish habitat)
- Remnant native vegetation at Quarantine Station
- Overwintering site for the Danaid butterfly

- Extensive recreational use eg. BBQ's, dog walking
- Recreational fishing
- Environmental buffer against storm surge
- Nursery for marine fish
- Maintain beachfront integrity as buffer for cyclone disturbances
- Up-drift coastal developments impeding sediment supply
- Impacts from recreational use eg. yachts, foot access
- Erosion adjacent to Jezzine Barracks by road activity





1. RIKES (1990) p13, 35-36.Appendic C4. 2. Wetlands of Townsville (1996) Report 96/28 p9-10, 39. 3. Townsville - Thuringowa Strategy Plan (1996) - NCDP. Figures 1,2 and 5 4. GBRMPA Zoning Information


Duck Creek - Magnetic Island [51] (Magnetic Island Sub Basin)

Site Description

- Wildlife habitat corridor: Riparian Corridor minor drainage line
- Heritage Listing and Zoning: Currently unassigned
- Natural Habitat Quality: Disturbed Habitat
- Conservation value: High

Uses and Issues

• Potential future urban development area





1. RIKES (1990) p35,36. 2. Wetlands of Townsville (1996) Report 96/28 p9-10, 39. 3. Townsville - Thuringowa Strategy Plan (1996) - NCDP p14 Appendix 2

Endeavour Creek and Gorge Creek – Horseshoe Bay [31] (Magnetic Island Sub Basin)

Site Description

- Wildlife habitat corridor: Contiguous Habitat Corridors
- Heritage Listing and Zoning: Currently unassigned
- Natural Habitat Quality: Disturbed Habitat
- Conservation value: Currently undefined

Uses and Issues

None listed





1. RIKES (1990) p35,36. 2. Wetlands of Townsville (1996) Report 96/28 p9-10, 39. 3. Townsville - Thuringowa Strategy Plan (1996) - NCDP p14 Appendix 2.

Freshwater Swamps – Cape Cleveland [9] (Alligator Creek Sub Basin and/or Haughton Basin)

Site Description

- Wildlife habitat corridor
- Heritage Listing and Zoning: Ross River to Alligator Creek Coastal area is under assessment for inclusion to the National Estate register
- Natural Habitat Quality: Natural Habitat
- Conservation value: High Large flying fox, ibis and egret colonies
- Habitat for migratory waterbirds subject to international treaties
- Vulnerable plant and bird species
- Semi-permanent water with vegetation relatively intact
- Regionally largest example of woodland developed an old beach ridge soils
- Part of Townsville Burdekin wetland aggregation listed in directory of important wetlands in Australia
- Barramundi nursery swamps

- Undamaged fire regime
- High density grazing and irrigation
- Exotic vines
- Supports recreational and commercial fisheries
- Urban and industrial expansion





1. RIKES (1990) pp.35-6. 2. Wetlands of Townsville (1996) Report 96/28 p8-9, 37. 3. Townsville - Thuringowa Strategy Plan (1996) – NCDP pp.251-52 Appendix 52, Section 2

Goondi Creek – South Townsville [10] (Lower Ross River Sub Basin)

Site Description

- Wildlife habitat corridor: Riparian Corridor major drainage line
- Heritage Listing and Zoning: Currently unassigned
- Natural Habitat Quality: Currently undefined
- Conservation value: Currently undefined
- Mangroves fish habitat
- Waterbird habitat

- Recreational use
- Scenic feature adjacent to urban zone
- 10th Field Supply Battalion development by Australian Defence Force





1. RIKES (1990) p35,36. 2. Wetlands of Townsville (1996) Report 96/28 p9-10, 39. 3. Townsville - Thuringowa Strategy Plan (1996) - NCDP p14 Appendix 2.

Gordon Creek - Idalia/South Townsville [11] (Lower Ross River Sub Basin)

Site Description

- Wildlife habitat corridor: Riparian Corridors major drainage line
- Heritage Listing and Zoning: Currently unassigned
- Natural Habitat Quality: Disturbed habitat
- Conservation value: High

- Adjacent to development site
- Refinery industry copper, zinc





1. RIKES (1990) p35,36. 2. Wetlands of Townsville (1996) Report 96/28 p9-10, 39. 3. Townsville - Thuringowa Strategy Plan (1996) - NCDP p14 Appendix 2.

Gustav Creek - Nelly Bay [32] (Magnetic Island Sub Basin)

Site Description

- Wildlife habitat corridor: Riparian Corridor minor drainage line
- Heritage Listing and Zoning: Currently unassigned
- Natural Habitat Quality: Transformed and/or Degraded Habitat
- Conservation value: Currently undefined
- Typical of a creek that produces habitat diversity

- Important conduit during storm flow
- Subject to septic tank releases
- Urbanisation
- Weeds
- Stormwater






1. RIKES (1990) p35,36. 2. Wetlands of Townsville (1996) Report 96/28 p9-10, 39. 3. Townsville - Thuringowa Strategy Plan (1996) - NCDP p14 Appendix 2.

Horseshoe Bay Foreshore [33] (Magnetic Island Sub Basin)

Site Description

- Wildlife habitat corridor: Riparian Corridors major drainage lines
- Heritage Listing and Zoning: Currently unassigned
- Natural Habitat Quality: Some natural habitat, some transformed and/or degraded habitat
- Conservation value: Currently unassigned
- Buffer to National Park
- Representation of vegetation types not protected within Magnetic Island Park
- Scenic amenity

- Tourism
- Outdoor and water-based recreation
- Boat mooring
- Urban development
- Area is part of long standing National Park proposal





1. RIKES (1990) p35,36. 2. Wetlands of Townsville (1996) Report 96/28 p9-1

Horseshoe Bay Swamp [34] (Magnetic Island Sub Basin)

Site Description

- Wildlife habitat corridor: Currently undefined
- Heritage Listing and Zoning: Currently unassigned
- Natural Habitat Quality: Natural Habitat, Disturbed Habitat
- Conservation value: High
- Waterfowl and waterbird habitat including rare species
- High densities of swamp hen
- Fish habitat including barramundi nursery
- Largest freshwater habitat on Magnetic Island

- Nature based recreation and eco-tourism
- Sewerage effluent (upstream catchment adjoining sewage treatment plant)
- Urban encroachment
- Exotic grass invasion
- Fire regime management
- Paperbark die-back
- Hydrological changes





1. RIKES (1990) p35,36. 2. Wetlands of Townsville (1996) Report 96/28 p9-10, 39. 3. Townsville - Thuringowa Strategy Plan (1996) - NCDP p14 Appendix 2

Kissing Point to Ross River – The Strand [19] (Lower Ross River Sub Basin)

Site Description

- Heritage Listing and Zoning: World Heritage below tide
- Natural Habitat Quality: Transformed and/or Degraded Habitat
- Conservation value: Currently undefined
- Dugong protection area
- Seagrass Small to medium sized beds
- Low diversity, high cover reef offshore (Middle Reef)
- Feeding grounds for dugongs and marine turtles

- Very high recreational aesthetic value
- Adjoining tourist and residential development
- Subject to cyclone damage
- Site of future development





1. RIKES (1990) p35,36. 2. Wetlands of Townsville (1996) Report 96/28 p9-10, 39. 3. Townsville - Thuringowa Strategy Plan (1996) - NCDP p14 Appendix 2.

Idalia Lagoons [12] (Stuart Creek Sub Basin)

Site Description

- Wildlife habitat corridor: Riparian Corridor minor drainage line
- Heritage Listing and Zoning: Currently unassigned
- Natural Habitat Quality: Transformed and/or Degraded Habitat
- Conservation value: Medium High
- Permanent freshwater habitat
- Habitat connectivity with Ross River estuary
- Fish habitat including suitability as barramundi nursery swamp
- Waterfowl and waterbird habitat
- Valuable ephemeral habitat in an urban area

- Area proposed for major urban development
- Buffers to be retained between residential "Fairfield" and adjacent wetland and riparian areas
- Hydrological connectivity with lower estuary (via channel adjacent Bowen Rd and Bruce Highway) needs to be maintained to retain fish habitat
- Exotic pasture grasses dominate riparian zone
- Cattle grazing and clearing has degraded riparian vegetation
- Pollution





1. RIKES (1990) p35,36. 2. Wetlands of Townsville (1996) Report 96/28 p9-10, 39. 3. Townsville - Thuringowa Strategy Plan (1996) - NCDP p14 Appendix 2.

Inlet Drains to Lakes [23] (Lower Ross River Sub Basin)

Site Description

- Wildlife habitat corridor: Currently undefined
- Heritage Listing and Zoning: Currently unassigned
- Natural Habitat Quality: Transformed and/or Degraded Habitat
- Conservation value: Currently undefined
- Potential fish habitat
- Potential waterbird habitat

- Urban Stormwater drain
- Important in Townsville's flood mitigation scheme
- Litter issues
- Fish nursery / connectivity for migration





1. RIKES (1990) p35,36. 2. Wetlands of Townsville (1996) Report 96/28 p9-10, 39. 3. Townsville - Thuringowa Strategy Plan (1996) - NCDP p14 Appendix 2.


Lakes Development Stage I [21] (Lower Ross River Sub Basin)

Site Description

- Wildlife habitat corridor: Currently undefined
- Heritage Listing and Zoning: Currently unassigned
- Natural Habitat Quality: Transformed and/or Degraded Habitat
- Conservation value: Currently undefined

- Important in flood mitigation
- Potential to be important for recreation
- Active management requirements
- Potential to be an important wildlife habitat (permanent water)
- Weeds
- Water quality (in general) and blue-green algae issues
- Recreational fishing





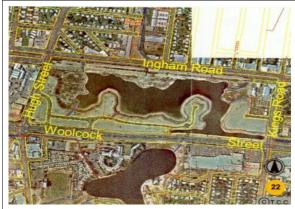
1. RIKES (1990) p35,36. 2. Wetlands of Townsville (1996) Report 96/28 p9-10, 39. 3. Townsville - Thuringowa Strategy Plan (1996) - NCDP p14 Appendix 2.

Lakes Development Stage II [22] (Lower Ross River Sub Basin)

Site Description

- Wildlife habitat corridor: Currently undefined
- Heritage Listing and Zoning: Currently unassigned
- Natural Habitat Quality: Transformed and/or Degraded Habitat
- Conservation value: Currently undefined

- Important in flood mitigation
- Potential to be important for recreation
- Potential to be an important wildlife habitat (permanent water)
- Flat Grade
- Weeds
- Water quality (in general) and bluegreen algae issues





1. RIKES (1990) p35,36. 2. Wetlands of Townsville (1996) Report 96/28 p9-10, 39. 3. Townsville - Thuringowa Strategy Plan (1996) - NCDP p14 Appendix 2.

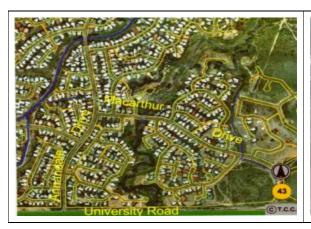
Lavarack Creek - Annandale [43] (Lower Ross River Sub Basin)

Site Description

- Wildlife habitat corridor: Riparian Corridor major drainage line
- Heritage Listing and Zoning: Currently unassigned
- Natural Habitat Quality: Transformed and/or Degraded Habitat
- Conservation value: Currently undefined

Uses and Issues

Increasing urbanisation





1. RIKES (1990) p35,36. 2. Wetlands of Townsville (1996) Report 96/28 p9-10, 39. 3. Townsville - Thuringowa Strategy Plan (1996) - NCDP p14 Appendix 2

Louisa Creek - Bohle [14] (Bohle River Sub Basin)

Site Description

- Wildlife habitat corridor: Riparian Corridor minor drainage line
- Heritage Listing and Zoning: Currently unassigned
- Natural Habitat Quality: Transformed and/or Degraded Habitat
- Conservation Value: Low Medium
- Fish and waterfowl habitat and associated flora and fauna
- Diverse indigenous aquatic fauna
- Locally rare vegetation eg. Dog's balls (Grewia sp.)
- Good stands of lowland woods including stands of blue gum (Eucalyptus tereticornis)

- Urban open space
- Site of Townsville City Council supported community riparian rehabilitation projects
- Exotic vegetation invasion
- Urban and industrial development in catchment
- Site is contiguous with Blakey's Crossing and the Town Common
- Upper catchment for conservation park





1. RIKES (1990) p35,36. 2. Wetlands of Townsville (1996) Report 96/28 p9-10, 39. 3. Townsville - Thuringowa Strategy Plan (1996) - NCDP p14 Appendix 2.

Magnetic Island – Beaches and Rocky Foreshores [52] (Magnetic Island Sub Basin)

Site Description

- Wildlife habitat corridor: Contiguous Habitat Corridors
- Heritage Listing and Zoning: GBRMP Marine National Park 'B' and General use 'B'
- Natural Habitat Quality: Currently undefined
- Conservation value: Very High
- Baitfish nursery food for marlin
- Extensive coral growth
- Conservation area in Horseshoe Bay conserving a weeping tea-tree (Melaleuca leucadendra) wetland
- Seagrass beds. Large beds of low to high density adjoins mangrove and reef habitats
- Feeding ground for dugongs and marine turtles

- General recreation
- Tourism
- Aquaculture (Oyster Farm)
- Subject to cyclone damage
- Weed invasion
- Grazing
- Fire





Mindham Creek Drain – Mindham Park [41] (Lower Ross River Sub Basin)

Site Description

- Wildlife habitat corridor: Riparian Corridor major drainage line
- Heritage Listing and Zoning: Currently unassigned
- Natural Habitat Quality: Transformed and/or Degraded Habitat
- Conservation value: Currently undefined

- Major drainage system
- Flat grade
- Designed to detain stormwater in heavy rain
- Urbanisation
- Weeds





1. RIKES (1990) p35,36. 2. Wetlands of Townsville (1996) Report 96/28 p9-10, 39. 3. Townsville - Thuringowa Strategy Plan (1996) - NCDP p14 Appendix 2.

Mt St John Area – Bohle River [15] (Bohle River Sub Basin)

Site Description

- Wildlife habitat corridor: Riparian Corridor minor drainage line
- Heritage Listing and Zoning: Currently unassigned
- Natural Habitat Quality: Transformed and/or Degraded Habitat
- Conservation value: High
- Key area for maintenance of Town Common Environmental Park waterfowl and waterbird populations

- Ecotourism/education
- Nutrient retention basin
- Grazing
- Weeds
- Artificial wetland for sewage treatment
- Sewage treatment plant





1. RIKES (1990) p35,36. 2. Wetlands of Townsville (1996) Report 96/28 p9-10, 39. 3. Townsville - Thuringowa Strategy Plan (1996) - NCDP p14 Appendix 2.

Nelly Bay Foreshore [35] (Magnetic Island Sub Basin)

Site Description

- Wildlife habitat corridor: Riparian Corridors major drainage line
- Heritage Listing and Zoning: currently unassigned
- Natural Habitat Quality: Transformed and/or degraded habitat
- Conservation value: Currently unassigned
- Offshore seagrasses and coastal mudflats
- Fringing reefs

- Tourism
- Outdoor recreation
- Sewage treatment plant location
- Buffer to National Park
- Impacts on reefs by anchor damage, trampling and marina development
- Adjacent to shipping channel
- Urbanisation





1. RIKES (1990) p35,36. 2. Wetlands of Townsville (1996) Report 96/28 p9-10, 39. 3. Townsville - Thuringowa Strategy Plan (1996) - NCDP p14 Appendix 2

One Mile Creek [6] (Lower Ross River Sub Basin)

Site Description

- Wildlife habitat corridor: Riparian Corridor minor drainage line
- Heritage Listing and Zoning: Currently unassigned
- Natural Habitat Quality: Transformed and/or Degraded Habitat
- Conservation value: Currently undefined

- Exotic vegetation invasion
- Abutting low lying residential development
- Eutrophication
- Fire
- Litter
- Periodic closure of mouth





1. RIKES (1990) p35,36. 2. Wetlands of Townsville (1996) Report 96/28 p9-10, 39. 3. Townsville - Thuringowa Strategy Plan (1996) - NCDP p14 Appendix 2

Pee Wee Creek [16] (Bohle River Sub Basin)

Site Description

- Wildlife habitat corridor: Contiguous Habitat Corridors
- Heritage Listing and Zoning: Currently unassigned
- Natural Habitat Quality: Transformed and/or Degraded Habitat
- Conservation value: Currently undefined
- Corridor from Mt Louisa to Town Common Environmental Park

- Major drainage input into Town Common Environmental Park
- Buffers noise from growing industrial area
- Important tributary to Bohle River
- Upstream urban catchment (adjoining industrial catchment)
- Weeds





1. RIKES (1990) p35,36. 2. Wetlands of Townsville (1996) Report 96/28 p9-10, 39. 3. Townsville - Thuringowa Strategy Plan (1996) - NCDP p14 Appendix 2

Picnic Bay Foreshore [36] (Magnetic Island Sub Basin)

Site Description

- Wildlife habitat corridor: Riparian Corridors major drainage line
- Heritage Listing and Zoning: National Park in area
- Natural Habitat Quality: Transformed and/or degraded habitat
- Conservation value: Currently unassigned
- Seagrass beds offshore (dugong and marine turtle feeding, fish habitat)
- Reefs offshore

- Tourism
- Outdoor recreation e.g. swimming and snorkelling
- Ferry terminal
- Urban development





1. RIKES (1990) p35,36. 2. Wetlands of Townsville (1996) Report 96/28 p9-10, 39. 3. Townsville - Thuringowa Strategy Plan (1996) - NCDP p14 Appendix 2

Rocky Springs [45] (Stuart Creek Sub Basin)

Site Description

- Wildlife habitat corridor: Riparian Corridors major drainage lines
- Heritage Listing and Zoning: Currently unassigned
- Natural Habitat Quality: Some disturbed habitat, some transformed and/or degraded habitat
- Conservation value: Low

Uses and Issues

• Site of potential future urban development





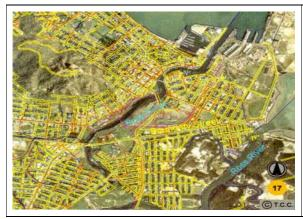
1. RIKES (1990) p35,36. 2. Wetlands of Townsville (1996) Report 96/28 p9-10, 39. 3. Townsville - Thuringowa Strategy Plan (1996) - NCDP p14 Appendix 2

Ross Creek [17] (Lower Ross River Sub Basin)

Site Description

- Wildlife habitat corridor: Riparian Corridor major drainage line
- Heritage Listing and Zoning: Currently unassigned
- Natural Habitat Quality: Transformed and/or Degraded Habitat
- Conservation value: High
- Wetland complex composed of commercial port, rock breakwaters, mangrove estuaries, saltpans and marine grasslands
- Fish habitat supporting important recreational fishery
- Estuarine crocodile habitat

- Public open space with high level of recreational use
- Recreational fishing and boating
- Commercial port
- Boat mooring
- Heavy industry in catchment
- Fuel spills
- Stormwater management High Priority
- TPA are managing various aspects
- Urban catchment Numerous inflow points
- Flat grade
- Weeds





1. RIKES (1990) p35,36. 2. Wetlands of Townsville (1996) Report 96/28 p9-10, 39. 3. Townsville - Thuringowa Strategy Plan (1996) - NCDP p14 Appendix 2.


Ross River - Aplin's Weir to Rooney's Bridge [28] (Lower Ross River Sub Basin)

Site Description

- Wildlife habitat corridor: Riparian Corridor major drainage line
- Heritage Listing and Zoning: Currently unassigned
- Natural Habitat Quality: Transformed and/or Degraded Habitat
- Conservation value: High Wildlife habitat
- Waterfowl habitat including rare species

- Nature-based recreation
- Recreational fishing
- Horse-swimming (below Aplin's Weir)
- Urban runoff
- Urbanisation
- Riverbank stabilisation
- Noxious weed control





1. RIKES (1990) p35,36. 2. Wetlands of Townsville (1996) Report 96/28 p9-10, 39. 3. Townsville - Thuringowa Strategy Plan (1996) - NCDP p14 Appendix 2.

Ross River – Black's Weir to Gleeson's Weir [26] (Lower Ross River Sub Basin)

Site Description

- Wildlife habitat corridor: Riparian Corridor major drainage line
- Heritage Listing and Zoning: Currently unassigned
- Natural Habitat Quality: Transformed and/or Degraded Habitat
- Conservation value: High
- Waterfowl habitat including rare species

- Urban catchment
- Stormwater management required to maintain or improve water quality
- Riparian vegetation heavily infested with exotic grass
- Floating aquatic weeds
- Maintenance of riparian zone buffer required
- Previously cleared riparian areas now landscaped parkland
- Encroaching urban areas require native revegetation to maintain habitat integrity





1. RIKES (1990) p35,36. 2. Wetlands of Townsville (1996) Report 96/28 p9-10, 39. 3. Townsville - Thuringowa Strategy Plan (1996) - NCDP p14 Appendix 2.

Ross River – Gleeson's Weir to Aplin's Weir [27] (Lower Ross River Sub Basin)

Site Description

- Wildlife habitat corridor: Riparian Corridors major drainage line
- Heritage Listing and Zoning: Currently unassigned
- Natural Habitat Quality: Transformed and/or degraded habitat
- Conservation value: High
- Feral freshwater crocodile population
- Waterbird habitat
- Fish habitat

- Local residents have developed managed areas of the riparian zone
- Urbanisation of southern bank
- Riparian vegetation heavily infested with exotic grass
- Urban catchment
- Stormwater
- Floating aquatic weeds





1. RIKES (1990) p35,36. 2. Wetlands of Townsville (1996) Report 96/28 p9-10, 39. 3. Townsville - Thuringowa Strategy Plan (1996) - NCDP p14 Appendix 2.

Ross River – Reservoir to Black's Weir [25] (Lower Ross River Sub Basin)

Site Description

- Wildlife habitat corridor: Riparian Corridor major drainage line
- Heritage Listing and Zoning: Currently unassigned
- Natural Habitat Quality: Transformed and/or Degraded Habitat
- Conservation value: High
- Waterfowl habitat (including rare species)

- Nature and water based recreation (e.g. water skiing)
- Commercial eel fishery
- Recreational Barramundi fishery
- Riparian vegetation heavily infested with exotic grass
- Floating aquatic weeds require integrated approach for control
- Potential conflict exists between use for water skiing and sand extraction
- Urban catchment stormwater management required to maintain water quality
- Fishing pressure





1. RIKES (1990) p35,36. 2. Wetlands of Townsville (1996) Report 96/28 p9-10, 39. 3. Townsville - Thuringowa Strategy Plan (1996) - NCDP p14 Appendix 2.

Ross River – Rooney's Bridge to Mouth [29] (Lower Ross River Sub Basin)

Site Description

- Wildlife habitat corridor: Riparian Corridor Major drainage line
- Heritage Listing and Zoning: Currently unassigned
- Natural Habitat Quality: Transformed and/or Degraded Habitat
- Conservation value: High
- Wildlife Habitat
- Largest Sacred Ibis colony in northern Queensland
- Flying fox habitat

- Boat Mooring
- Recreational fishing
- Aquaculture
- Urban and industrial encroachment, stormwater inputs and other contaminants





1. RIKES (1990) p35,36. 2. Wetlands of Townsville (1996) Report 96/28 p9-10, 39. 3. Townsville - Thuringowa Strategy Plan (1996) - NCDP p14 Appendix 2.

Ross River - catchment above Dam [56] (Upper Ross River Sub Basin)

Site Description

• Wildlife habitat corridor: Riparian corridor

Heritage Listing and zoning: Currently unassigned

Conservation value: High

- Grazing
- Bank erosion
- Clearing within the catchment
- Water quality for portable supply
- Sand and gravel extraction





1. RIKES (1990) p35,36. 2. Wetlands of Townsville (1996) Report 96/28 p9-10, 39. 3. Townsville - Thuringowa Strategy Plan (1996) - NCDP p14 Appendix 2

Ross River Reservoir [57] (Upper Ross River Sub Basin)

Site Description

- Wildlife habitat corridor: Currently undefined
- Heritage Listing and Zoning: Artificial wetland of national significance listed in ANCA (1996)
- Natural Habitat Quality: Transformed and/or Degraded Habitat
- Conservation value: High
- Supports major populations of waterfowl and waterbirds and acts as a drought refuge
- The principal habitat of the rare cotton pygmy goose
- Fish habitat
- Riparian vegetation

- Potable water supply
- Potential for public open space and outdoor recreation
- Commercial eel fishery
- Development of recreation potential
- Control of aquatic weeds
- Cattle grazing
- Extraction of gravel





Sach's Creek - Oak Valley [58] (Upper Ross River Sub Basin)

Site Description

- Wildlife habitat corridor: Riparian Corridor minor drainage line
- Heritage Listing and Zoning: Currently unassigned
- Natural Habitat Quality: Transformed and/or Degraded Habitat
- Conservation value: High
- Permanent lagoons
- Fish and other wildlife habitat

- Upper catchment for Ross River Dam
- Agricultural runoff
- Public open space and nature based recreation within an expanding rural residential area





1. RIKES (1990) p35,36. 2. Wetlands of Townsville (1996) Report 96/28 p9-10, 39. 3. Townsville - Thuringowa Strategy Plan (1996) - NCDP p14 Appendix 2

Sandfly Creek [61] (Stuart Creek Sub Basin)

Site Description

- Wildlife habitat corridor: Currently unassigned
- Heritage Listing and Zoning
- Natural Habitat Quality: Some natural habitat
- Conservation value: High

- Sewage disposal
- Productive coastal area
- Industrial activities
- Landfill
- Recreational fishing





1. RIKES (1990) p35,36. 2. Wetlands of Townsville (1996) Report 96/28 p9-10, 39. 3. Townsville - Thuringowa Strategy Plan (1996) - NCDP p14 Appendix 2

Slippery Rocks Creek – Rocky Springs [47] (Stuart Creek Sub Basin)

Site Description

- Wildlife habitat corridor: Riparian Corridor Contiguous Habitat Corridors
- Heritage Listing and Zoning: Currently unassigned
- Natural Habitat Quality: Disturbed Habitat, Transformed and/or Degraded Habitat
- Conservation value: High
- Diverse riparian vegetation
- Wildlife habitat
- Habitat linkage between Mt Elliott National Park and the Three Sisters Mountains

- Nature-based recreation
- Weed invasion
- Excessive fire regime
- Grazing
- Urban Development





1. RIKES (1990) p35,36. 2. Wetlands of Townsville (1996) Report 96/28 p9-10, 39. 3. Townsville - Thuringowa Strategy Plan (1996) - NCDP p14 Appendix 2

Stoney Creek - Roseneath [48] (Stuart Creek Sub Basin)

Site Description

- Wildlife habitat corridor: Riparian Corridor major drainage line
- Heritage Listing and Zoning: Currently unassigned
- Natural Habitat Quality: Disturbed Habitat, Transformed and/or Degraded Habitat
- Conservation value: Medium High

- Weed infestation
- Quarry
- Ephemeral stream
- Stability of channel and banks





1. RIKES (1990) p35,36. 2. Wetlands of Townsville (1996) Report 96/28 p9-10, 39. 3. Townsville - Thuringowa Strategy Plan (1996) - NCDP p14 Appendix 2

Stuart Creek - Stuart [18] (Stuart Creek Sub Basin)

Site Description

- Wildlife habitat corridor: Riparian Corridor major drainage line
- Heritage Listing and Zoning: Currently unassigned
- Natural Habitat Quality: Disturbed Habitat, Transformed and/or Degraded Habitat
- Conservation value: Low but Medium to High for lower catchment
- Diverse riparian vegetation
- Permanent freshwater lagoons
- Fish habitat (including barramundi)
- Best example of riparian gallery forest in Townsville area
- Major drainage area into South Bank
- Aesthetic value high

- Public open space/nature based recreation/education
- Exotic vegetation invasion including introduced pasture grasses
- Loss of riparian vegetation
- Riparian vegetation rehabilitation
- Mixture of urban light industrial open space development
- Water quality issues
- Industrial activity in catchment
- Urban and domestic activity





1. RIKES (1990) p35,36. 2. Wetlands of Townsville (1996) Report 96/28 p9-10, 39. 3. Townsville - Thuringowa Strategy Plan (1996) - NCDP p14 Appendix 2.

Three Mile Creek - Pallarenda [49] (Lower Ross River Sub Basin)

Site Description

- Wildlife habitat corridor: Riparian Corridor minor drainage line
- Heritage Listing and Zoning: Currently unassigned
- Natural Habitat Quality: Disturbed Habitat
- Conservation value: Currently undefined
- Fish and waterbird habitat

- Popular recreational fishing area
- Fish nursery
- Connectivity with Town Common





1. RIKES (1990) p35,36. 2. Wetlands of Townsville (1996) Report 96/28 p9-10, 39. 3. Townsville - Thuringowa Strategy Plan (1996) - NCDP p14 Appendix 2

Townsville Town Common (Bohle River Sub Basin)

Site Description

- Wildlife habitat corridor: Contigous habitat corridors
- Heritage Listing and Zoning: Part of National Estate registered as Townsville Town Common and Environs by AHC
- Natural Habitat Quality: Natural Habitat
- Conservation value: Conservation reserve
- Conservation Park
- Important bird feeding and breeding habitat (subject to Japan Australia and China Australia Migratory Bird Agreements)
- Fish nursery (including Barramundi)
- Diversity of habitat type

- Nature-based recreation
- Eco-tourism
- Requires control of exotic weed (rubber vine, noogoora burr, chiney apple, guinea grass, lantana, stinking passionfruit, snake weed, para grass, martinia)
- Introduced fish (Tilapia, Gambusia)
- Industrial catchment, requires water quality control
- Recreational vehicle disturbance
- Feral animals
- Fire





1. RIKES (1990) p35-36, 39 Appendix A11. 2. Wetlands of Townsville (1996) Report 96/28 p21 3. Townsville - Thuringowa Strategy Plan (1996) - NCDP p46 Appendix 2, Figure 1,2 & 5.

Vantassel Creek - Pallarenda [20] (Stuart Creek Sub Basin)

Site Description

- Wildlife habitat corridor: Riparian Corridor minor drainage line
- Heritage Listing and Zoning: Currently unassigned
- Natural Habitat Quality: Transformed and/or Degraded Habitat
- Conservation value: High

- Downstream industrial development
- Ephemeral wetland



1. RIKES (1990) p35,36. 2. Wetlands of Townsville (1996) Report 96/28 p9-10, 39. 3. Townsville - Thuringowa Strategy Plan (1996) - NCDP p14 Appendix 2.

West Point to Cockle Bay Foreshore [53] (Magnetic Island Sub Basin)

Site Description

- Wildlife habitat corridor: Contiguous Habitat Corridors
- Heritage Listing and Zoning: Currently unassigned
- Natural Habitat Quality: Natural Habitat, Transformed and/or Degraded Habitat
- Conservation value: Very High
- Important seagrass beds (dugong, fish habitats)
- Complex mangrove, fringing reefs, sand dunes and salt pans
- Contains aboriginal sites
- Productive fish habitat

- Education: Aboriginal sites
- Supports significant bait fishery and fish nursery
- Potential for development of infrastructure associated with ferry reserve within Cockle Bay
- Adequate buffers and waste water controls need to apply to any further rural residential development
- Grazing
- Weeds





1. RIKES (1990) p35-36, 39 Appendix C2. 2. Wetlands of Townsville (1996) Report 96/28 p8 3. Townsville - Thuringowa Strategy Plan (1996) - NCDP p63 Appendix 2, Figure 1,2 & 5. 4. ANCA (1996)

Whites Creek Catchment - Nome [50] (Alligator Creek Sub Basin)

Site Description

- Wildlife habitat corridor: Riparian Corridor minor drainage line
- Heritage Listing and Zoning: Currently unassigned
- Natural Habitat Quality: Transformed and/or Degraded Habitat
- Conservation value: Low Medium

- Public open space and nature based recreation within an expanding rural/residential and urban area
- Invasion of exotic vegetation, e.g. chinee apple
- Rural residential encroachment into riparian zone





1. RIKES (1990) p35,36. 2. Wetlands of Townsville (1996) Report 96/28 p9-10, 39. 3. Townsville - Thuringowa Strategy Plan (1996) - NCDP p14 Appendix 2

Woolcock Street Channel [24] (Lower Ross River Sub Basin)

Site Description

- Wildlife habitat corridor: Currently undefined
- Heritage Listing and Zoning: Currently unassigned
- Natural Habitat Quality: Transformed and/or Degraded Habitat
- Conservation value: Currently undefined

- Urban stormwater drainage
- Secures Lakes base flows & flushing
- Balance flow for Lakes
- Urban catchment
- Weed invasion
- Water quality issues





1. RIKES (1990) p35,36. 2. Wetlands of Townsville (1996) Report 96/28 p9-10, 39. 3. Townsville - Thuringowa Strategy Plan (1996) - NCDP p14 Appendix 2.